## Asbestos Minerals Sites – Initial Screening

Conducted by North Carolina Division of Waste Management, in cooperation with US EPA Region IV and North Carolina Division of Public Health, Health Hazards Control Unit

A. SITE INFORMATION Site Number: NC-47						
Historical Name	Corundum Hill	Mine				
Latitude / Longitude	35.14823N -83.2	8988V	V			
State, County, nearest City/Town	North Carolina, Macon, Franklin					
Site Type	<u>x</u> Mine		Prospect		Occurrence	
Mineral reported	chrysotile		crocidolite	tremo	lite	Other (name)
Minoral reported	amosite	<u>X</u> antho	_ ohyllite	actino	olite	

<b>B. INFORMATION</b>	Pratt and Lewis (1905, p. 41, 86-91, plate VI). Hunter (1941, p. 104-106).		
SOURCES	Hunter and others (1942, p.15, plate 8). Murdock and Hunter (1946, p. 31,		
(include publication date)	34, plate 13). USGS 7.5' Topo Maps: Corbin Knob (7/1/87). USGS		
	Orthophotoquad for Corbin Knob (4-3-95). Jackson Co. NCDOT road		
	map (2005)		
	http://www.ncdot.org/it/gis/DataDist/GISCountyMap_TIFs.html.		

C. SITE AND AREA RECONNAIS	ANCE Date of Site					
	Reconnaisance 11/9/05					
1. Was the site located and a site						
visit completed?	<u>x</u> Yes No, site could not be located					
_						
	(Please attach a topographic map print showing the site)					
2. Is the site property developed and						
in use of any kind?	<u>x</u> Yes No, site is wooded / undeveloped					
3. Land use on site (check all that	<u>x</u> Residential Commercial Industrial					
apply)	Recreational (golf course, park, etc.)					
	Construction or clearing in progress					
	Other (please describe below)					
4. Are there large areas of bare soil	Yes (Please describe below)					
visible on the property?	<u>x</u> No					
5. Are there residences, apartments,						
stores or businesses, or day care						
facilities on the site, or within 200	Please note which, and describe the item and its location					
feet of it?	(relative to the site) below.					
6. Where is the nearest residence,	<u>x</u> N/A (addressed at 5 above)					
place of business, or place frequented						
by local residents located, in relation	(Place and distance/direction to site)					
to the site?						
7. Are any physical barriers present	YesxNo					
(fences, gates) that prevent access?						
	Description					

## D. ADDITIONAL INFORMATION

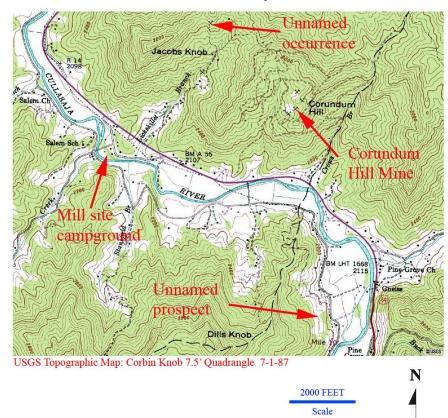
(Indicate by letter and number which topic the information supports)


- A. The mine was operated to recover corundum. Pratt and Lewis (1905, p.88) reported the presence of anthophyllite in both acicular and fibrous forms.
- C1- C3. The hill where the mine was located is now a private residential development with a maze of unpaved roads. The old mine workings were not visited. The workings consisted of open pits and underground workings going down as much as 300 feet. Old photos in Pratt and Lewis (1905) indicate mine waste and debris was scattered over a large area around the mine. Ore was sent via flume down to the Cullasaja River where the mill was located. The mill site is now a campground.
- C5. The residential development on Corundum Hill contains in excess of 50 homes. It is unknown how many of these are within 200 feet of the old workings.

## **Directions to Mine:**


The Corundum Hill mine is about 5 miles southeast of Franklin on the north side of U. S. Highway 64. It is one mile west of the community of Gneiss and lies within a private residential development called Corundum Hill.

## Corundum Hill Mine Macon County





USGS Orthophotoquad: Corbin Knob 7.5' Quadrangle 4-3-95



Color IR orthophoto of the Corundum Hill area.




View of Corundum Hill area from the south.




The residential development on Corundum Hill contains over 50 homes.



The old Corundum Hill mill site is now a campground.



From Pratt and Lewis (1905)



ENTRANCE TO TUNNEL ON BIG VEIN, BETWEEN PERIDOTITE AND GNEISS, CORUNDUM HILL, MACON COUNTY, N. C.

From Pratt and Lewis (1905)

